
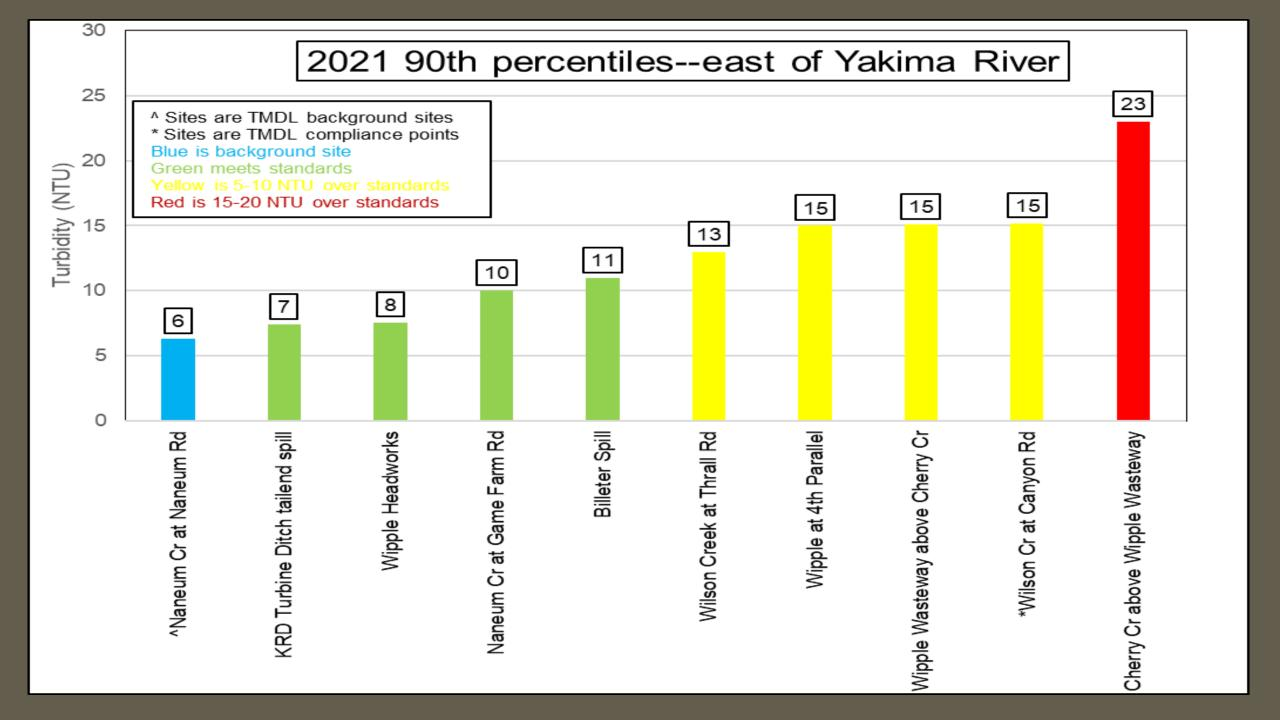
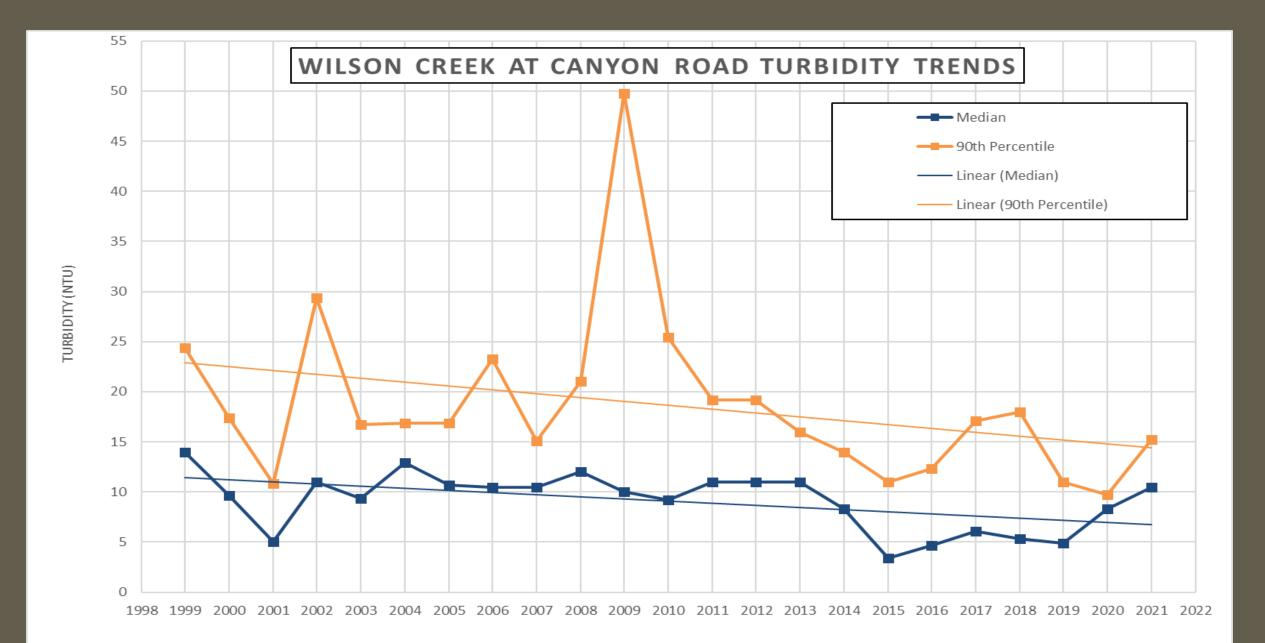
KCWP WATER QUALITY RESULTS 2021

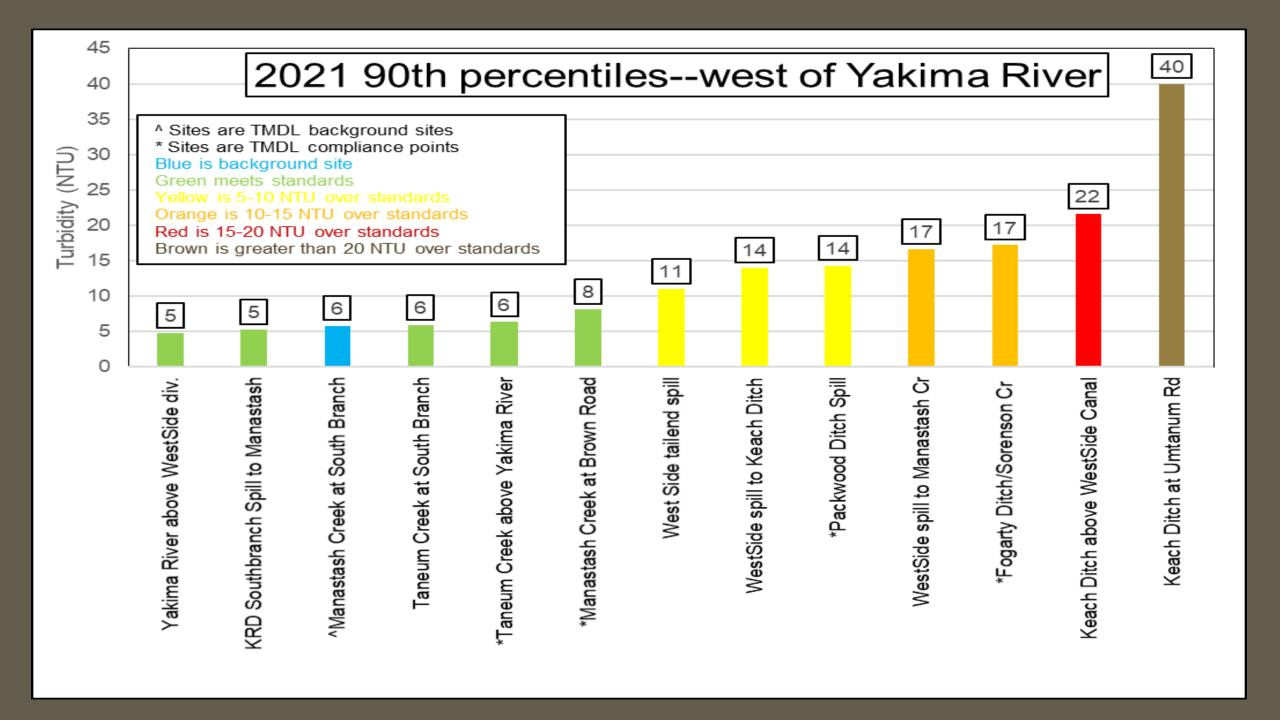
REVIEW

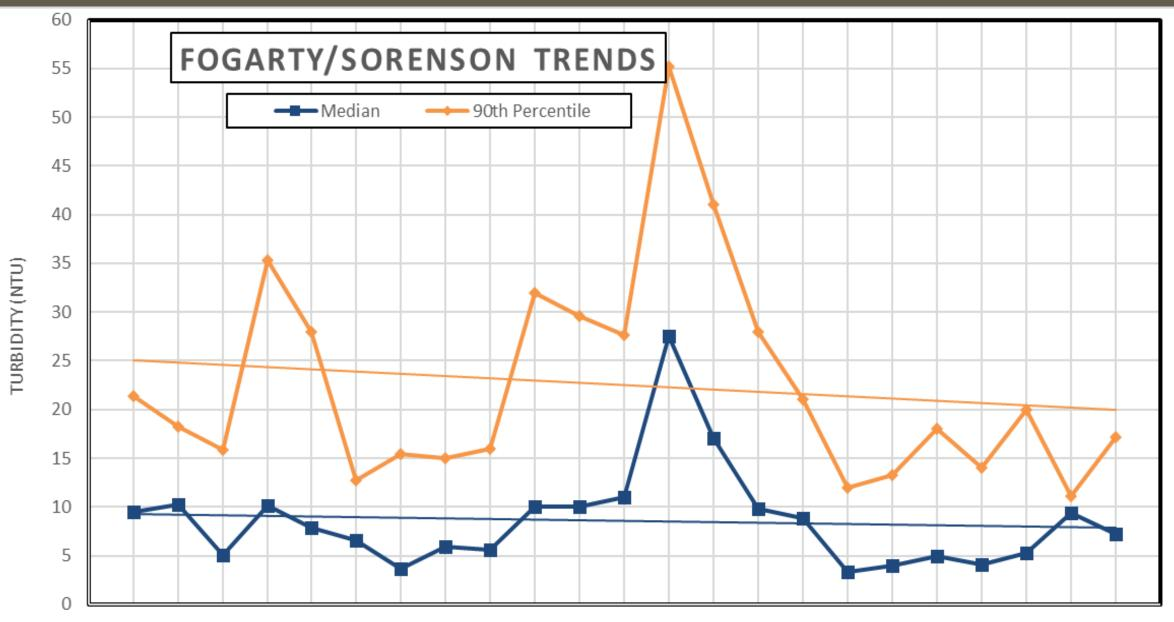
- Data collection started in 1997 (approximately)
- Washington State Department of Ecology issued a Total Maximum Daily Load (TMDL/Water cleanup plan) for sediments in 1999—latest check was 2019
- Targets were established that to determine/demonstrate progress
- KCWP studies proved bi-weekly sampling wasn't sufficient to monitor local water quality
- Weekly sampling has been ongoing
- Other datasets include temperature, flows, etc.



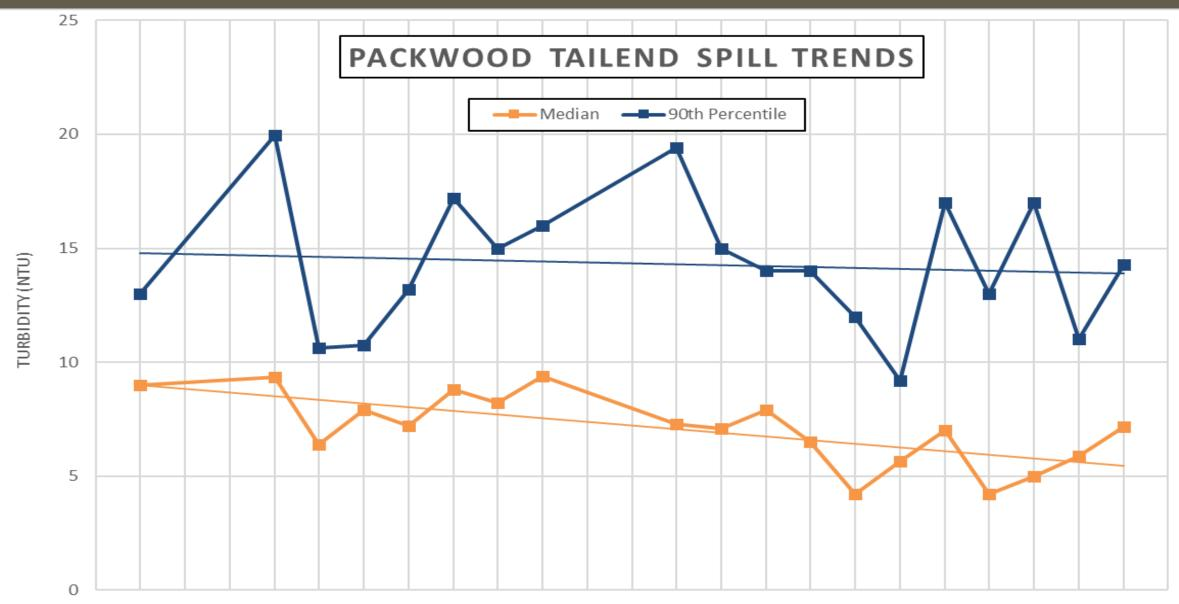




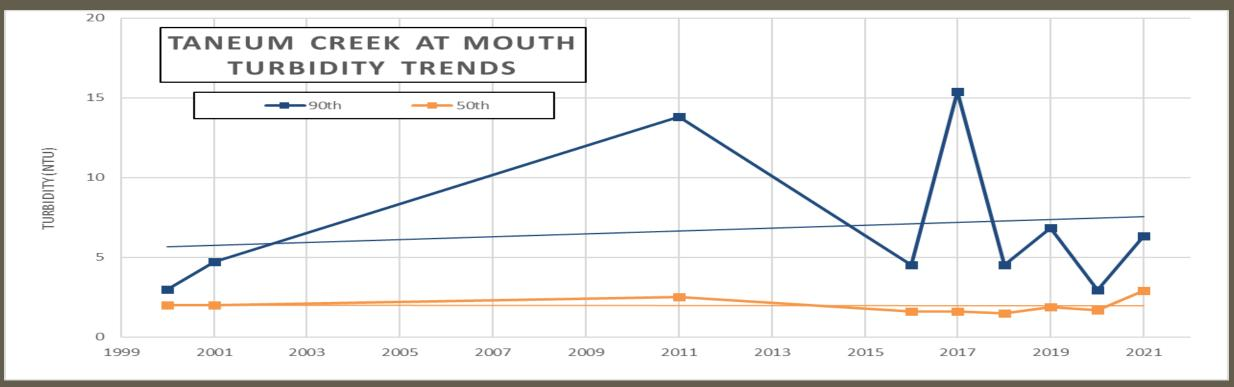


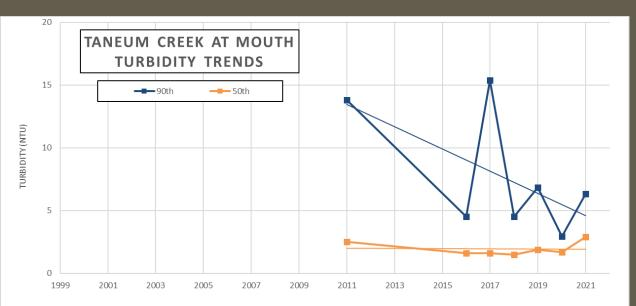


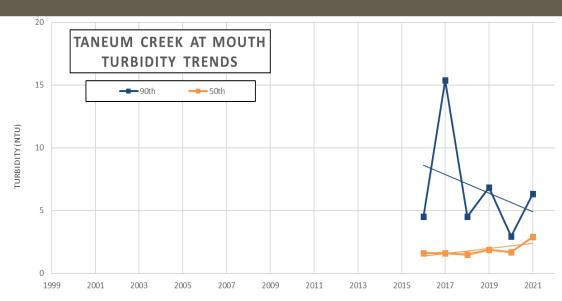
1998 1999 2000 2001 2002 2003 2004 2005 2006 2007 2008 2009 2010 2011 2012 2013 2014 2015 2016 2017 2018 2019 2020 2021 2022



1998 1999 2000 2001 2002 2003 2004 2005 2006 2007 2008 2009 2010 2011 2012 2013 2014 2015 2016 2017 2018 2019 2020 2021 2022







TAKEAWAYS

- Compliance points
 - Met target:
 - Taneum Creek at mouth
 - Manastash Creek at Brown Rd
 - Were within 5-10 NTU of target:
 - Wilson Creek at Canyon Rd (+2)
 - Packwood Ditch (+3)
 - Fogarty/Sorenson (+6)

- Actions needed:
 - Continue on-farm support for irrigators in any way possible
 - Implement solutions, including infrastructure, in long-term problem areas where issues are not the result of on-farm irrigation practices
 - Continue monitoring to support irrigators and the VSP process